# Transboundary Water Governance and Institutional Effectiveness in the Lower Mekong Delta

An analysis of the Mekong River Commission

Julie Pellizzari

FSR Climate Change Annual Conference Florence, 28-29/11/2019





## Transboundary Water Governance

WATER REPRESENTS ONE OF THE MOST IMPORTANT NATURAL RESOURCES FOR OUR PLANET

WATER IS A FINITE RESOURCE, IT NEEDS TO BE USED WITH GOOD GOVERNANCE

«A WATER CRISIS IS OFTEN A CRISIS OF GOVERNANCE» (GLOBAL WATER PARTNERSHIP, 2000)

«TRANSBOUNDARY WATER GOVERNANCE IS INTERCONNECTED AND INTERTWINED WITH SEVERAL DEVELOPMENT RELATED ISSUES, SUCH AS SOCIAL, ECONOMIC, ENVIRONMENTAL, LEGAL AND POLITICAL ASPECTS; AT THE INTERNATIONAL, REGIONAL AND LOCAL LEVELS.» (BISWAS, 2008)

«INSTRUMENTS FOR WATER MANAGEMENT EMERGED FROM INTEGRATED WATER RESOURCES MANAGEMENT, TO LEARNING-BASED ADAPTIVE GOVERNANCE, UNDERSTANDING THAT WATER IS A CROSS CUTTING PROBLEM» (GUPTA ET AL, 2013)

INTEGRATED WATER RESOURCE MANAGEMENT (IWRM) IS THE APPROACH USED IN TRANSBOUNDARY WATER GOVERNANCE

IWRM IS A UNIVERSAL APPROACH TO MANAGE WATER RESOURCES, AND TO COORDINATE SOCIAL AND ECONOMIC NEEDS FOR DEVELOPMENT AND ENVIRONMENTAL PROTECTION WITH RIPARIANS



#### The Mekong River Basin Characteristics: 795,000 km2 (21) Length of mainstream: 4,400 km (12) 15,000 m<sup>3</sup>/s (8) Average discharge: KUNMING CHINA VIET NAM MYANMAR LAOS **GULF OF TONKIN** THAILAND BANGKOK CAMBODIA Basin boundary PHNO: HO CHI MINH CITY Upper Mekong Basin Lower Mekong Basin (MRC) **GULF OF THAILAND** Rank in the world Flow contribution 100 200 300 km

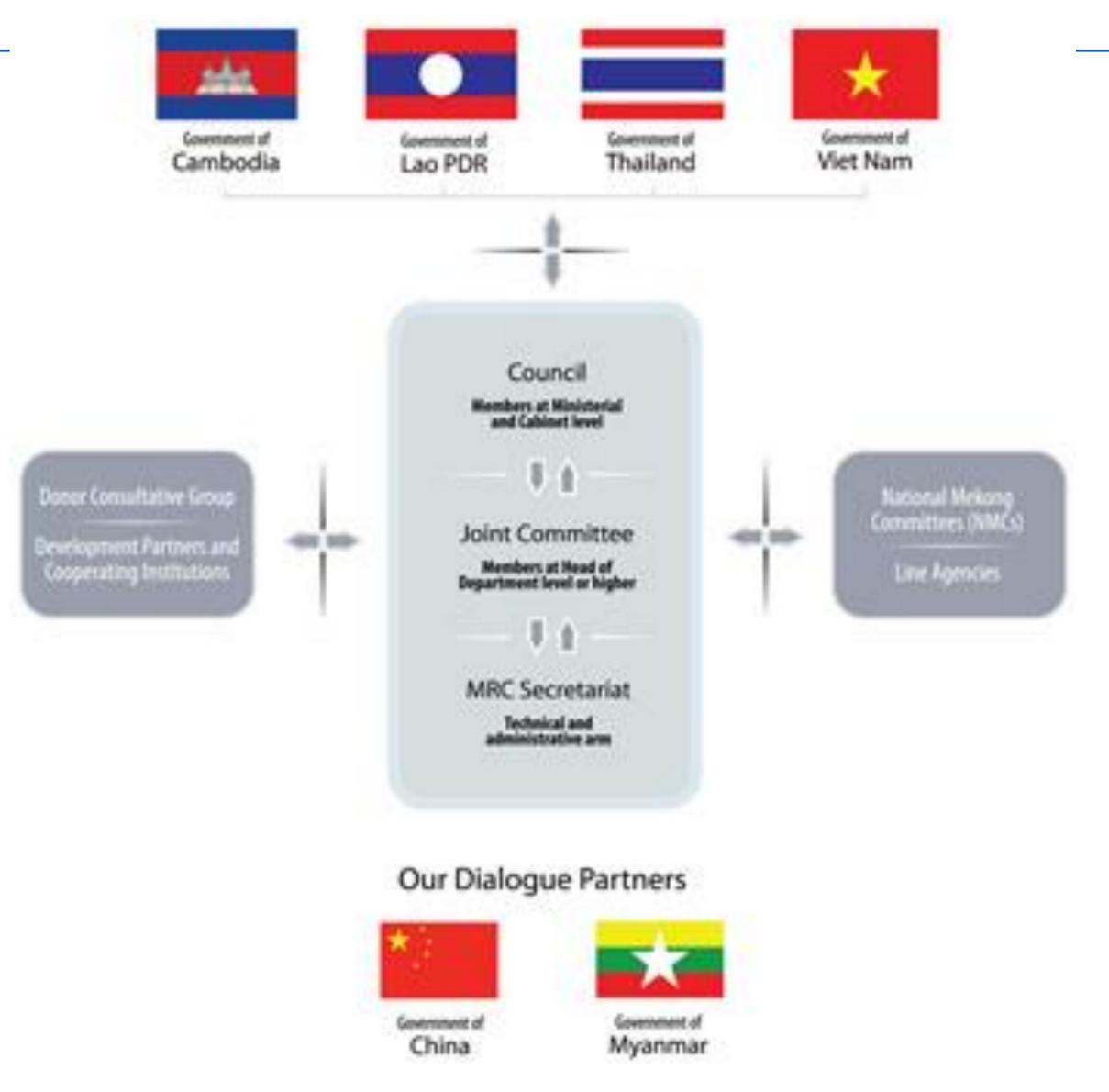
#### The Mekong Delta

- •There are many rivers globally that needs better water management, the iconic Mekong Delta it has been at the epicenter of contemporary debates for years
- •The Mekong Delta is the 10<sup>th</sup> largest river in the world. It starts from China, crossing three provinces, continuing into Myanmar, Laos, Thailand, Cambodia and Vietnam, before ending in the South China Sea



### The Mekong River Commission governance structure

- •The Mekong River Commission (MRC) established in 1995 is an agreement between Cambodia, Laos, Thailand and Vietnam
- •China and Myanmar are dialogue partners
- The MRC is divided in three body: the Council, the Joint Committee and the Secretariat





#### MRC Structure: Positive VS Negative Aspects

- Inclusion of sustainable development and environmental and ecological balanace concepts
- Creation of the Basin Development Plan (BSD)
- IWRM approach included in the 1995 Agreement

- China and Myanmar are *not* included in the MRC
- BDP does *not* have a binding agreement between MRC member states
- *Upstream* vs *downstream* economic interests





Burnthist monks celebrate the Meking River during a Proce Walk in 2013, CSuthep Kntsanavann.

#### The Lower Mekong Dams:

#### A TRANSBOUNDARY WATER CRISIS

The governments of Laos, Cambodia, Thailand, and Vietnam are planning to build eleven large hydropower dams on the Lower Mekong River. If built, these dams would destroy the river's rich biodiversity and threaten the food security of millions of people

The Mekong River is one of the world's great rivers. Starting on the Tibetan Planeau, the river travels through six countries before it forms the Mekong Delta in Vietnam and empries into the South China Sea. Although China has built several dans on the opper Thiiland, and Virtnam—continues to flow freely. Over 60 million people depend on the Lower Mekong River for food, income, health, and their cultural identity. Vet the four governments have revived plans to build a series of mega-dams across the river to generate electricity, even though better options exist.

proposals impossible for several decades. This has now changed.

In the 1990s, the Chinese government began to build a curcule of large dams on the Upper Mekong. In the mid-2000s, Chinese, Thai, Vietnamese, and Malaysian companies revised plans for eleven large hydropower projects on the Lower Mekong Mainstream. Nine of shose proposed dams would be in Laos, and two would be in part of the ever, the lower stretch-shared by Cambodia, Laon. Cambodia, Most of the electricity would be sold to Thulland and

When the dams were fine proposed, there was limited understanding of the ways that people depend on the Mekong River and its ecosystems. The darm' economic, social, and environmental risks were roomly understood. Now that the threats posed by the Mekong. Plans for a series of dams on the Lower Melong River date back. dams have become clearer, tensions have grown between the people to the 1950s, but war and instability in the region made these who will profit from the dams and those who will bear the inquets.

#### Gap, Conflict and Challenges

Gap: between the regional and national decision making process

Conflict: between upstream and downstream riparians

#### Challenges:

- IWRM principles are *not* fully applied by the MRC member states
- Dams construction by China affects the sustainability of the Lower Basin of the MD and its local livelihood

### Theories in Hydrogovernance

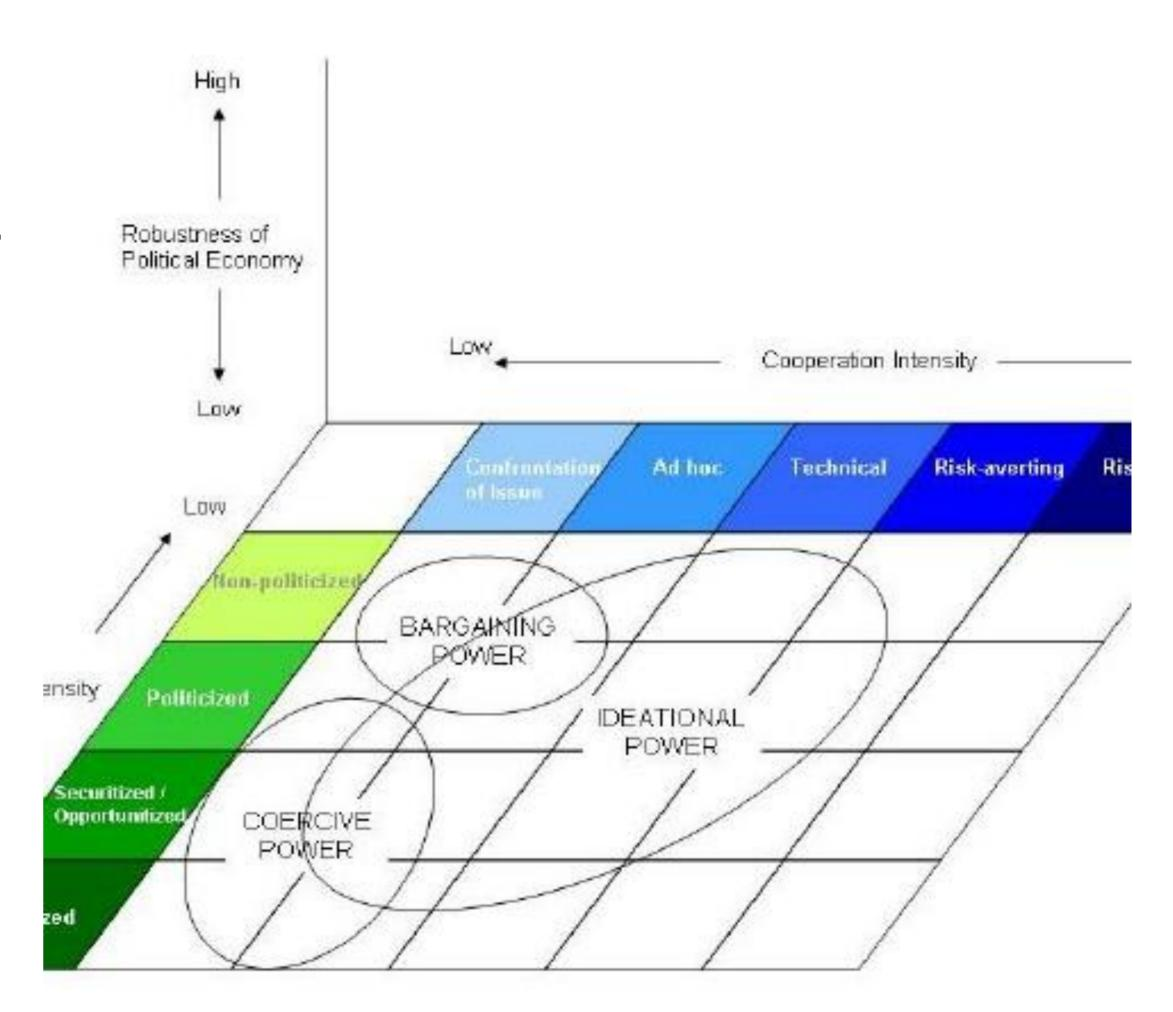
Neorealism

Liberal Institutionalism

TWINS approach

#### TWINS approach

- •Water relations are under circumstances of asymmetric power (Mirumachi & Allan, 2007)
- •the role of asymmetric power can explain *conflict* and cooperation relation
- •this power is expressed as coercive, bargaining and ideational power (Mirumachi & Allan, 2007)
- •The figure shows the three faces of power TWINS conceptual approach, where the different faces of power can be used *simultaneously*





#### MRC historical background

- In 1975 the Mekong Committee (MC) established the mandate to *«promote, coordinate, supervise and control planning and investigations of water resources development projects in the LMB»* (Article 4 of the Statute)
- The MC plan focused on designing tributary projects for dams constructions, mainly in Laos and Thailand
- Up to 1960s the WB financed many dam projects, US became an allay for Laos and Thailand
- After US decision to withdraw to financially support Southeast Asia, member countries faced critical issues in water resources management
- The figure shows the current situation of dams construction in the MD





#### BDP and GMS

- A review of the Basin Development Plan (BDP) was announced to reassess water resources development
- Western aid came back through the WB and the Asia Development Bank (ADB) offering financial help
- In 1992 the ADP established the Greater Mekong Sub-Region programme (GMS)
- The GMS focused on member states' economic growth, rather than its natural resources preservation → it negatively affects local livelihood and it raises inequalities
  - •In 1995, the MRC is created in a severe period of water scarcity
  - Introduction of Article 2 and 5, marked a turning point in the MD water management
  - •The MRC did not specify the BDP as a binding plan for MRC member states → the MRC institutional effectiveness appears weak



### Measuring Institutional Effectiveness

	INDICATORS	ASSESSMENTS	
OUTPUTS	Rules, Mandates, Tasks, Goals	Binding rules and clear mandates, tasks and goals	
	Inclusiveness	Inclusion of all Riparians	
	Non-Compliance, Monitoring & Reporting, Audit &	Existence of mechanisms and procedures to strength	
	Dispute Mechanism	institutional effectiveness	
	Decision-Making Process	Decision making process is designed in order to achieve	
		effectiveness	
OUTCOMES	Database & Data	Effectiveness and reliability of data	
	Leadership	Effective leadership or not	
	Stakeholder participation	Inclusion of all actors involved with water resources	
		management in transboundary water governance	
IMPACTS	Environmental impacts	Environmental consequences on the MRC effectiveness	
	Social and Economic impacts	The MRC's impacts at social and economic level in the MD	

Table of Indicator for Measurement Institutional Effectiveness (Source: Young, 2011)





## M-IWRM Project Laos & Thailand

- The goal of the M-IWRMP is to institutionalize IWRM approaches and principles in the region via the MRC framework and its member countries.
- The projects addresses IWRM challenges in the Lower Mekong Basin (LMB) through a three tier approach, combining interlinked regional, national and transboundary initiatives (Basin-Thailand, 2013)

Mekong River Commission

Mekong Integrated Water Resources Management Project
(M-IWRMP)

Project Document

Transboundary Cooperation for River Basin Management between Lao PDR and Thailand

in

Xe Bang Hieng Basin-Lao PDR and Nam Kam Basin-Thailand

Final

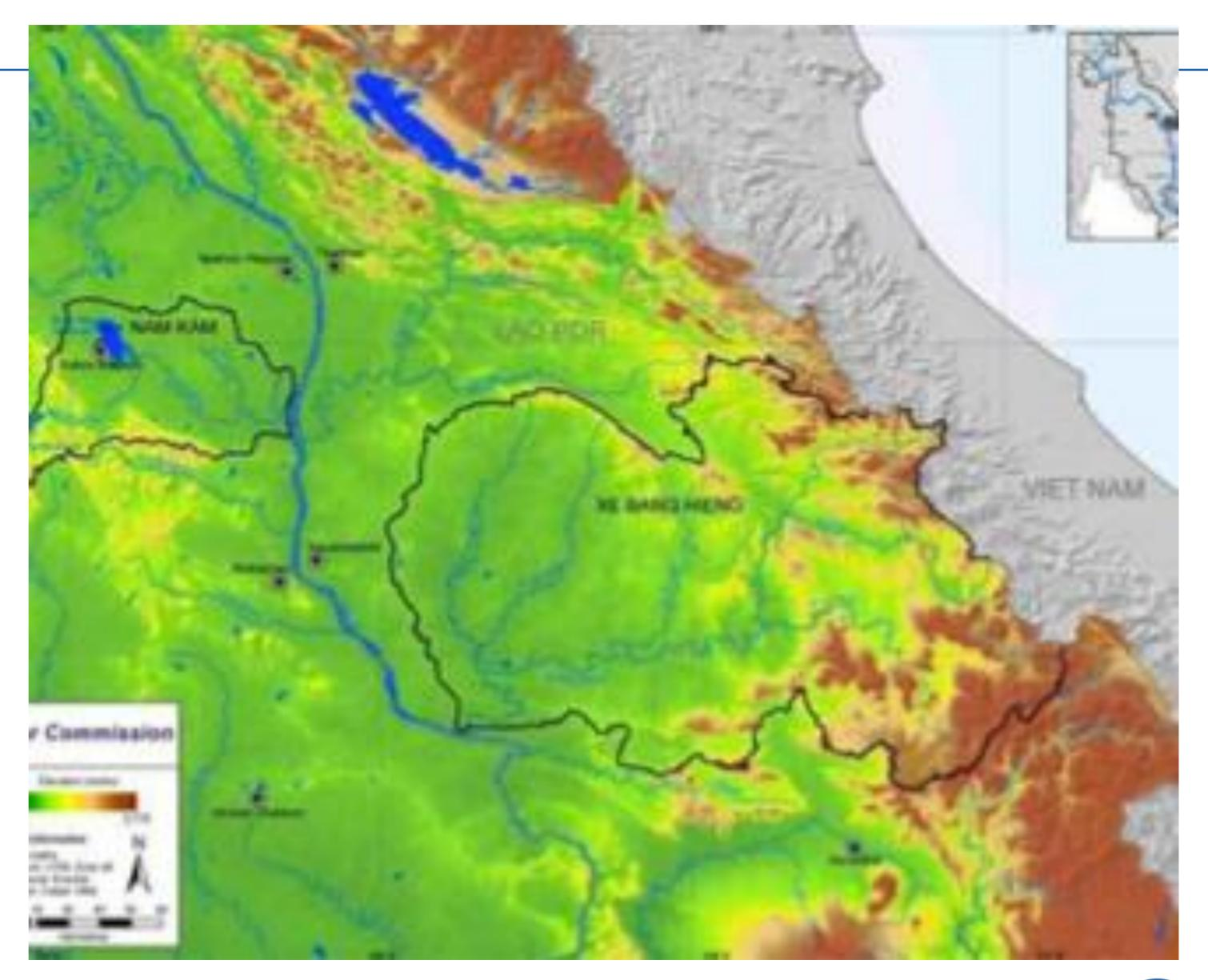
MRC Secretariat at Vientiane, Lao PDR

15 November 2013



#### Xe Bang Hieng basin of Laos & Nam Kam River basin of Thailand

- The Xe Bang Hieng basin and the Nam Kam River are located near each other and they share similar livelihood, water resources problems and IWRM issues
- They both contribute to the flow and quality of the Mekong River





#### Results of the Project

Support pro-poor development, sustainable livelihoods and maintain mainstream of the Mekong River Goal: Enhanced transboundary cooperation between Lao PDR and Thailand and Objective: improved river basin management, Outcome 3: Outcome 2: Outcome 1: RBCs/RBPs and working groups Strengthened transboundary Knowledge and IWRM tools to applying IWRM principles and support river basin planning and cooperation and effective preparing IWRM-based river basin management being used effectively transboundary project implementation and management management plans Output 2.1: Databases and base maps of Output 3.1: Project implementation and Output 1.1: RBCs and working groups established management structures established the river basin Output 3.2: Data and information Output 1.2: Capacity needs identified Output 2.2: State and trends of the river shared, experiences and lessons and capacity built basins exchanged and MRC PDIES Procedure Output 1.3: Enhancement of river basin applied Output 2.3: Demonstration and networks and knowledge transferred to application of relevant IWRM tools to Output 3.3: Effective transboundary sub-basin level support river basin planning and project implementation and management Output 2.4: IWRM-based river basin management management plans and action plans focused on integrated wetland and flood management and sustainable irrigation development

#### Interviews

- How effective have been the intervention of the MRC in the water management of the Mekong Delta?
- How far the role of the MRC has helped facilitating a better governance and management of the Mekong Delta?
- To what extent the political economy conflict of Southeast Asia countries had an impact on the water management of the MD?
- •International organizations (World Bank, UNEP, etc.) have given financial help to tackle negative impacts in the MD. How effective they have been?

Interviewee	Name	Organization/ Occupation	Contact
1	Dr. Dang Thanh Lam	Deputy Director, Southern Institute for Water Resource Planning	dangthanhlamvn@yahoo. com
2	Dr. Dang Kieu Nhan	Vice Director, Mekong Delta Development Research Institute, Can Tho University	dknhan@ctu.edu.vn
3	Dr. Le Anh Tuan	Deputy Director, Research Institute for Climate Change (DRAGON institute - Mekong)	atuan@ctu.edu.vn
4	Dr. Ho Long Phi	WACC -Water Management and Climate Change	hlphi.wacc@yahoo.com



#### 2010-2016 VS 2016-2020 BDP

- MRC BDP 2016-2020 aims to implement access to data monitoring available for the public
- There are still *gaps* in implementation of the MRC procedures, especially in relation with data requirements and their use
- Lack of awareness of the MRC's actions in relations with the national planning → *limited dialogue and cooperation* about national implications at the regional level and *scarce inclusion* of member countries in the national dialogue
- The MRC is *not* fully included in the policy decision-making of dams constructions
- In 2019 and 2020 it is foreseen to attain a *realistic* approach:
- Decentralization of activities in river basin management
- Improvement of monitoring activities
- Advanced systems for data sharing and information



Basin Development
Strategy 2016-2020



Mekong River Commission
Cambodia - Lao PDR - Thailand - Viet Nam
For sustainable development



#### Analysis of Findings



The M-IWRM project had successful results, with specific regards to better data monitoring and evaluation; IWRM adaptation; database implementation to track water challenges



Interviewees responses confirmed that MRC intervention in water management has been effective only in part



The MRC's lack of coordination in decision-making shows the current lack of *horizontal coordination* between national ministries and *vertical coordination* between various level of governments



The lack of clear objectives for data assessment and lack of communication at the national level to access data → low effective jurisdictional river management



Non inclusion of China in the MRC represents a big gap to enhance effective water governance

#### Conclusions

- MRC needs to build trust and cooperation
- Engagement of multi-stakeholders actors
- «Public participation increases policy effectiveness because additional information is provided» (Holmes & Scoones, 2000)
- «Including experiences and management practices from local stakeholders, could increase the link between the RBO and water resources users at the local level» (Miller & Hirsch, 2003)
- The MRC lack of coordination and the inability of information about water management had severe impacts on local communities
- The MRC (in)effectiveness has proved to be higher during the period going from the Cold War to BDP 2010-2016
- It is envisaged that through:
- 1. The inclusion of upstream countries in the MRC
- 2. The public participation in transboundary water governance
- → the hope for a sustainable MD and the achivement of MRC efecttiveness can be tangible



#### References

- Biswas, A.K. (2008). Integrated Water Resources Management: Is it Working? Water Resources Development 24(1):5-22.
- Global Water Partnership (2002). Towards water security: A framework for action. Retrieved August 7, 2017 from: https://www.ircwash.org/sites/default/files/GWP-2000-Towards.pdf
- Gupta, J., Pahl-Wostl, C., & Zondervan, R. (2013). 'Glocal' water governance: a multi-level challenge in the Anthropocene. Current Opinion in Environmental Sustainability, 5(6), 573-580.
- Cooley, H., Christian-Smith, J., Gleick, P. H., Allen, L., & Cohen, M. (2009). Understanding and reducing the risks of climate change for transboundary waters. Oakland: Pacific Institute, 96.
- Mirumachi, N., & Allan, J. A. (2007). Revisiting transboundary water governance: Power, conflict cooperation and the political economy. In *Proceedings from CAIWA* international conference on adaptive and integrated water management: Coping with scarcity. Basel, Switzerland (Vol. 1215).
- Basin-Thailand, N. K. (2013). Mekong Integrated Water Resources Management Project. Benner, T., Streck, C., & Witte, J. M. (2003). Progress or Peril? Networks and Partnerships in Global Environmental Governance. The Post-Johannesburg Agenda. Berlin: Global Public Policy Institute.
- Holmes, T., & Scoones, I. (2000). Participatory environmental policy processes: experiences from North and South.
- Miller, F., & Hirsch, P. (2003). Civil society and internationalized river basin management. University of Sydney: Australian Mekong Resource Centre.



### Thank you for your attention

RECEIPT has received funding under the European Union HORIZON 2020 Grant agreement number 820712.



